
The Gloucester – Stroud Valley

- Pilot Leigh Ivin
- Photographer Dean Sewell A Groundswell Gloucester Inc project
- Funded by the people of Gloucester March 2014

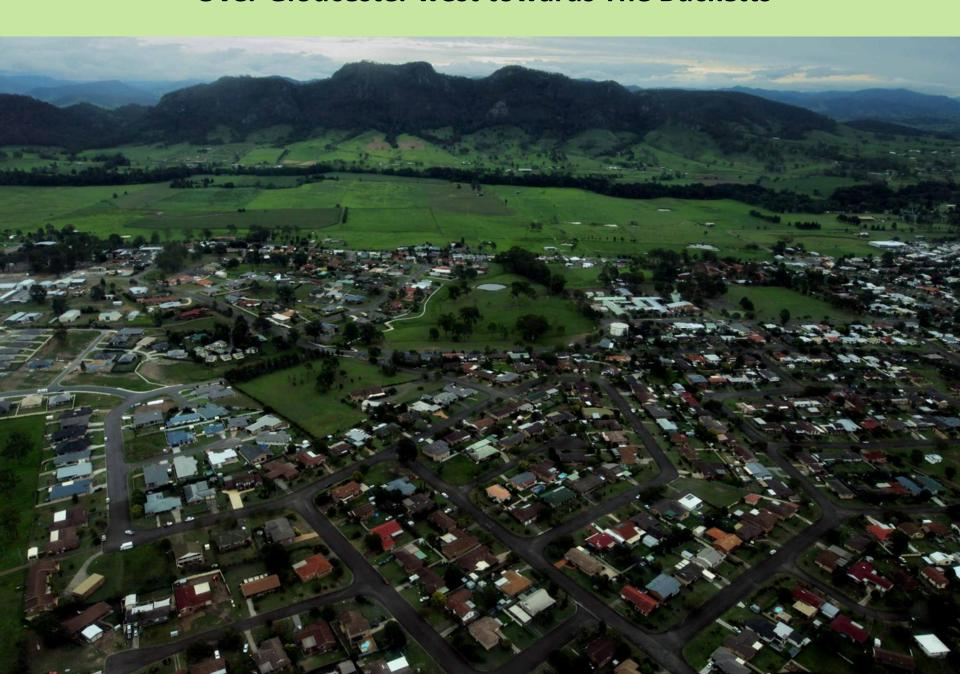
Gloucester township and The Bucketts



Looking over The Bucketts




Over Gloucester west towards The Bucketts




Over Gloucester looking south down the valley



Over The Bucketts east towards Gloucester



Stratford coal mine looking north east



Stratford coal mine rail loop



Forbesdale: Harris dairy farm



Stratford coal mine washery, loader and storage




Stratford coal mine: active pit and water-filled void



Gloucester floodplain looking north up the valley



Forbesdale: AGL ponds at Tiedman's



Forbesdale: low over AGL ponds at Tiedman's




Forbesdale: AGL ponds and irrigation plots looking west



West of Forbesdale looking over Avon & Gloucester Rivers



Stratford coal mine overview



Stratford coal mine and valley panorama



High over AGL ponds & irrigation plots looking north




Stratford coal mine active pit close-up



Maslen's dairy farm off Jacks Rd



Duralie coal mine haul roads near active pit



Duralie coal mine overview looking north



High over Gloucester looking south down the valley



In the Perfect Storm at Forbesdale

